Lessons learned on Groundwater Flooding in TOPSOIL



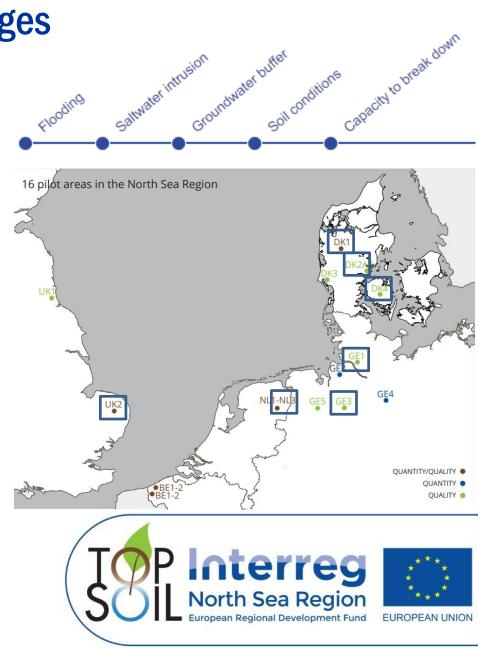


National Conference on Climate Adaption 2019 23rd of October 2019 Anders Juhl Kallesøe, GEUS



TOPSOIL pilots and challenges

- Groundwater flooding 1 of 5 challenges
- Groundwater flooding is investigated in 7 of the 16 pilots: <u>DK-1</u>, <u>DK-2</u>, <u>DK-4</u>, <u>GE-1</u>, <u>GE-3</u>, <u>NL-3</u>, <u>UK-2</u> (more or less intensively)



The challenges of groundwater flooding






The direct consequences - experienced in TOPSOIL

The urban environment

- Old sewers act as drainage (unintentional large water volumes at waste water plant)
- New sewers \rightarrow no drainage effect \rightarrow rising groundwater levels
- Rise in groundwater level due to changes in abstraction patterns (drinking water)
- Mobilization of contamination plumes
- City densification with urban development in low lying areas
 - Water in basements etc.




National Conference on Climate Adaption 2019

The direct consequences - experienced in TOPSOIL

The open land

- Groundwater flooding of fields/crops
- Many derived effects on agriculture (limited root zone, lower soil temp. etc.)



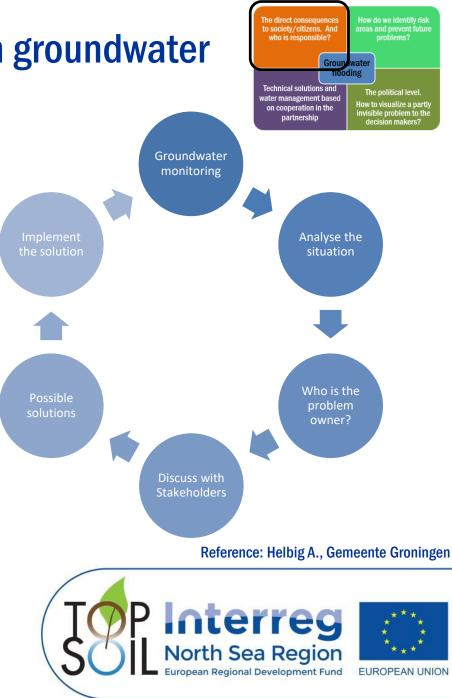
European Regional Development Fund

FUROPEAN UNIO

Shared experiences on urban groundwater monitoring and legislation

Lessons learned

- Urban groundwater monitoring network
 important
 - Predict and prevent problems
 - Identify problem owner
- The management of surface water is also of influence on the groundwater level in urban areas
- It is effective to regulate groundwater by a third drainage pipe in the sewer systems
- The importance of proper stakeholder involvement (clear communication plan)



Legislation – barrier or opportunity?

The cross border partnership is valuable in the process for adapting national legislation on groundwater flooding/rising groundwater

Example:

Clear Dutch legislation on shallow groundwater acts partly as an driver/input to push for changes in regulation in Denmark Dutch regulations on this topic since 2008

Figure to right: Danish scientific newspaper article describing challenges in the present Danish legislation

Reference: Helbig, A., Gemeente Groningen

National Conference on Climate Adaption 2019



Lovgivning bremser effektiv indsats mod stigende grundvand



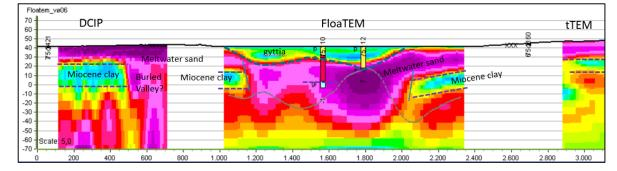
En metode udvåldet af forskreve fra Aarhus Universitet er i Sunds ved Herning blevet brugt til at kortlægge undergrunden omkring byen langt mere detaljøret, end man hidtil har kunnet. Det er gjort i et samarbejde med Geus, Herning Kommune og Region Midtjylland som en del af EU-projektet Top (Illustration: Geus)

Reference: Ingeniøren, August 2019



Added benefit in TOPSOIL pilots – new technical solutions

- Thorough subsurface mapping and modelling approach
- New geophysical investigation methods \rightarrow Tow-TEM and FloaTEM
- Detailed geological and hydrological models → technical models as scientific basis for estimating effective preventive measures
- Pilot DK1 Sunds (results presented in earlier session)



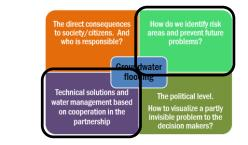




Photo from: Hydro Geophysics Group, Geoscience, Aarhus University

Reference GEUS, 2019



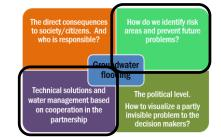
Modelling of rising groundwater levels and preventive measures

- Example from Odense (pilot DK4)
- Challenge
 - Climate induced increase in precipitation and extreme rain
 - Reduced groundwater abstraction in urban areas



0

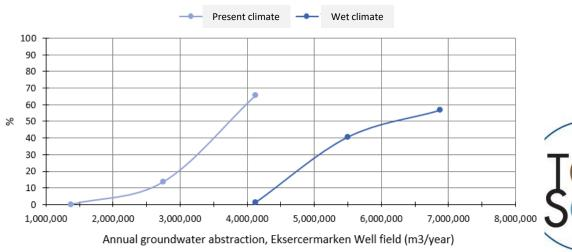
>2



Groundwater level m b. .g. s.

Tested measure: Increase in groundwater abstraction

Reduction in number of houses where groundwater level is 0-2 m b. g. s.





Reference: GEUS (Ane LaBianca)



TOPSOIL as a platform for communicating groundwater flooding to the political level



- TOPSOIL cases adds value on how to face/prevent groundwater flooding
- TOPSOIL acts as channel of communication to politicians in the North Sea region on groundwater-surface water projects
- Lessons learned gives perspectives on future focus in groundwater surface water management



References

Aarhus University, 2019; tTEM Mapping Sunds, Report number 05-03-2018, HydroGeophys-ics Group, March 2018

Auken E., Foged N., Larsen J. J., Lassen K. V. T., Maurya P. K., Dath S.M., Eiskjær T. T., 2019; tTEM – A towed transient electromagnetic system for detailed 3D imaging of the top 70 m of the subsurface; GEOPHYSICS, VOL. 84, NO. 1 (JANUARY-FEBRUARY 2019); P. E13–E22, 10.1190/GEO2018-0355.1

GEUS, Geological and Hydrological model for Sunds - Preventive measures for lowering the groundwater table now and in a future climate, September 2019 (final draft)

GEUS, Ane LaBianca, Model simulations, Odense, 2019

Ingeniøren, 2019; "Lovgivning bremser effektiv indsats mod stigende grundvand", Andersen U., August 2019

Helbig A., Gemeente Groningen, Netherlands; presentation from seminar on groundwater flooding, Vejle, November 2017

Laursen, R. K., SEGES; presentation from seminar on groundwater flooding, Vejle, November 2017



National Conference on Climate Adaption 2019